

Scott Mattes, PE, CIH Howard R. Green Company

Howard R. Green Company

About me

- Grew up on a farm near Clarinda, Iowa. Entered USAFA in 1992
- An engineer with over 12 years of experience in environmental engineering and industrial hygiene positions with organizations in the field, at headquarters (USAF and USEPA), and at a top-10 engineering university
- Education
 - Master of Science in Civil/Construction Engineering, Iowa State University, 1997
 - Bachelor of Science in Environmental Engineering and Bachelor of Science in Civil Engineering, United States Air Force Academy, 1996
- Registration
 - Nebraska Professional Environmental Engineer's license (E-10197)
 - Iowa Professional Environmental Engineer's license (#18035)
 - American Board of Industrial Hygiene Certified Industrial Hygienist (#8408 CP)
 - Hazardous Materials Technician
 - OSHA Hazardous Waste Operations and Emergency Responder

My Skills

- Leadership and Management
- Geospatial Solutions
- Environmental Compliance
- Environmental Site Assessments
- Industrial Hygiene

Outside Interests

- Family
 - Kim, Holly, and Paige
- Farming
 - 300 acres of timber, CRP, and corn and soybeans
- Hunting
 - Whitetail, turkey
- Woodworking and home improvements



My Career

- Officer United States Air Force
 - Bioenvironmental Engineer
 - Industrial Hygiene
 - Environmental Engineer
- Group Leader Howard R. Green Company
 - Geographic Information Systems (GIS)
 - Environmental Engineer
 - Industrial Hygiene



USAF Officer

- Protect environment
- Prevent illness/injury
- Keep the front-line warfighters healthy








Common Military Operations and their Hazards

Ops/Maintenance

– Noise







Ops/Maintenance (Cont.)

- Chemicals
- Confined Space







Ops/Maintenance (Cont.)

Radiofrequency Radiation







Ops/Maintenance (Cont.)

• Radiation--lasers







Civil Engineering

- Noise
- Asbestos/Lead Based Paint
- Chemicals
- Confined Space
- Worker Protection






Environmental Protection

- Vehicle/Aircraft Washing Effluent
- Haz and Rad Waste Sampling, Disposal
- Drinking and Waste Water Quality
- NPDES Sampling/Air Monitoring







Emergency Response


- Fuel Spills
- F-16's: Hydrazine
- Composite Materials
- Broken Arrow
- Space Shuttle Em. Landing
- Combustion by-products





Field Hygiene and Sanitation

- During Deployments
- During Humanitarian
 Operations
- "Tent Cities" a big risk
- Food, Water Safety



Drinking Water









Drinking Water






MAR 23 2003



Drinking Water



Waste Water







Waste Water







Hazardous Waste









My Experiences in the AF

- Harrier Jet Crash
- Sewer Lift Station
- Lead Pipes in Daycare Facility









My Experiences in the AF Pentagon 9/11







My Experiences in the AF

• Pentagon 9/11












My Experiences in the AF

• Capitol Hill Anthrax







My Experiences in the AF

• USAFA Instructor












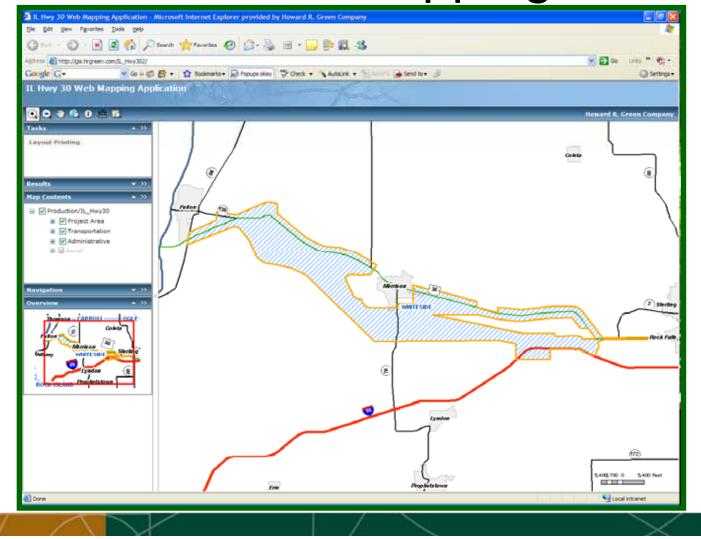


Group Leader – Howard R. Green Company

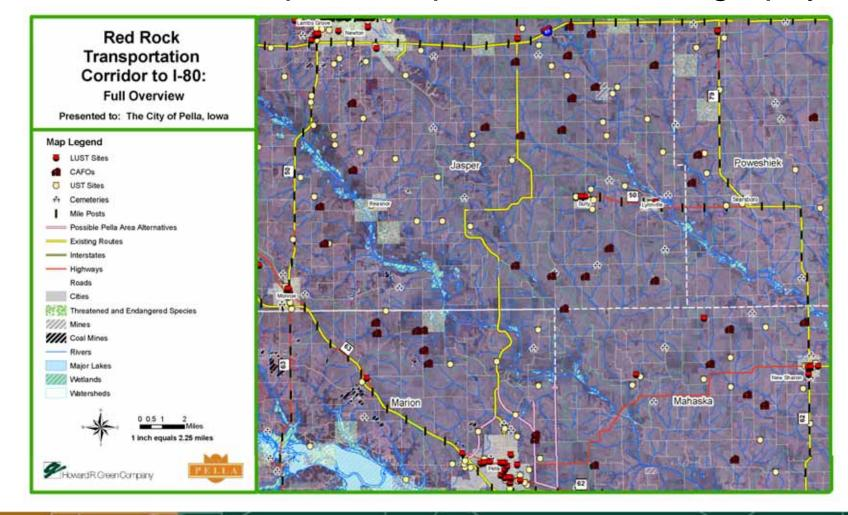
- Deliver Solutions for Clients
 - Leadership
 - Technical Oversight and Guidance
- Communicate!



Solutions – Web Mapping Services



Solutions – Map Development and Cartography



Solutions – Mobile GIS

• The extension of an organization's GIS from



the office ...



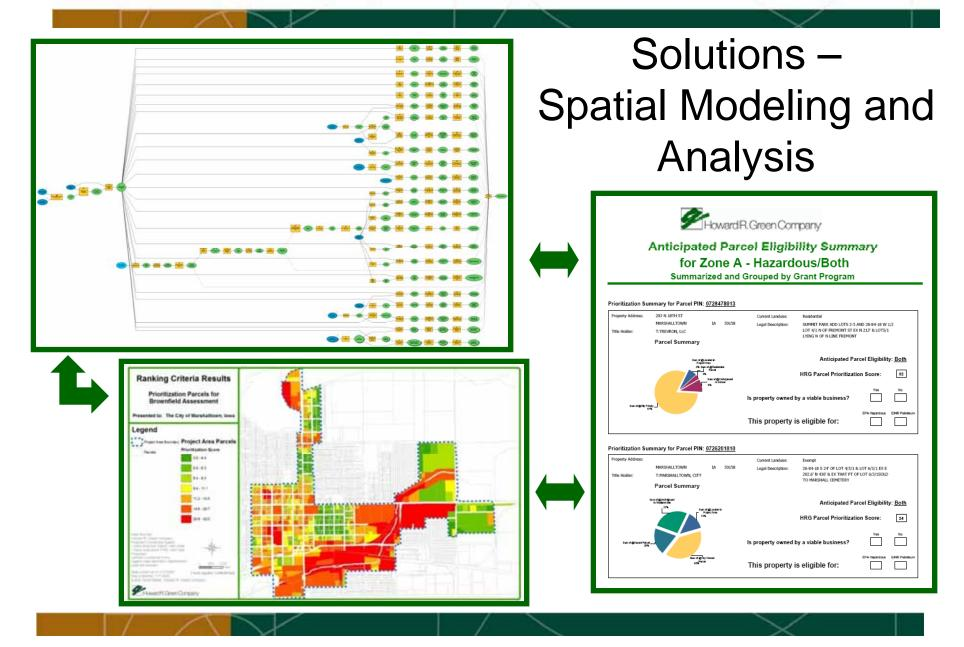
Solutions – Mobile GIS Programming

Image: Contract of the contract of
--

Solutions – Database Reporting

	(1987	CUE Wetla	nds Delineation Manual)			
Project/Site: <u>A New Site</u> Applicant/Owner: John Doe				Date: 10/23/05 County: Audubon		
Investigator: Ted McCaslin				State: IA		
Normal Circumstances Exist on t	the site?		M	Community ID:	S/S	
Is the site significantly disturbed (Atypical Situation)?			Transect ID:	245D		
the area a potential Problem Area (If needed) explain on reverse.)			Ø	Plot ID:	432D	
(
GETATION						
Dominant Species	<u>Stratum</u>	Indicator	Dominant Species	<u>Stratum</u>	Indicator	
 Aster lateriflorus—calico/starved aster—FACW- 	W. Vine	FAC///	9. Polygonum punctatum-dott smartweed-OBL	ed VV. Vine	OBL*	
2. Carex amphibolanarrow-leaf	S/S	OBL	10. Rotala ramosior-toothcup		FACW+	
sedgeFAC+ 3. Carex lacustrislake sedge-	Herb.	FACW	11. Rubus allegheniensiscome blackberryFACU+	non Herb.	FAC+	
-OBL			12. Sambucus canadensis-	Herb.	FACW	
 Carex trichocarpa—hairy-fruit sedgeOBL 	S/S	FACW	-common elderberryFACM 13. Sphaeralcea angustayello-		FACW	
5. Ceratophyllum demersum- -coontailOBL	Herb.	OBL	false mallow-			
6. Eleocharis compressa-flat-stem		FACW+*	14. Teucnum canadenseam. germander/wood sageFAC	Tree	FACW*	
spikerushFACW 7 Helianthus annuuscommon		FAC	15, Trifolium hybridum-alsike cloverFAC-	Herb.	FACW	
sunflowerFAC-			16. Ulmus americanaamericar	S/S	FAC*	
8 Panicum dichotomiflorumfall panicum-FACW-	Tree	FAC+	elmFACW-		I	
ercent of Dominant Species that ai excluding FAC-). emarks: Fantastic.	e OBL, FACV	VOFFAG	2	5		
andrea. Formostic.						
DROLOGY	Recorded Data (Describe in Remarks):			Wetland hydrology indicators:		
1 Recorded Data (Describe in Re				cators:		
Precorded Data (Describe in Re Stream, Lake, or Tid			Primary Indicators:			
1 Recorded Data (Describe in Re			Primary Indicators:	ed ed in Upper 12 Inche	s	
]_ Recorded Data (Describe in Re Siream, Lake, or Tid Aerial Photographs			Primary Indicators:	ed d in Upper 12 Inche arks	s	
Recorded Data (Describe in Re Stream, Lake, or Tid Stream, Lake, or Tid Aerial Photographs Other			Primary Indicators:	ed ed in Upper 12 Inche arks es	s	
Recorded Data (Describe in Re Stream, Lake, or Tid Stream, Lake, or Tid Aerial Photographs Other			Primary Indicators:	ed ed in Upper 12 Inche arks es st Deposits e Patterns in Wetlan	ds	
Recorded Data (Describe in Re Stream, Lake, or Tid Aerial Photographs No Recorded Data Available eld Observations:	le Gauge	53 (in)	Primary Indicators: Inundate Saturate Water M Drift Lind Sedamer Dranagy Secondary Indicato	ed d in Upper 12 Inche arks ss tt Deposits e Patterns in Wetlan rs (2 or more require	ds ad):	
Recorded Data (Describe in Re M Streem, Lake, or Tid M Streem, Lake, or Tid M Streem, Lake, or Tid M Recorded Data Available No Recorded Data Available eld Observations: Depth of Surface Water:	le Gauge	53 (in.)	Primary indicators: Dimundate Saturate Water M Dim Lini Dimundate Market Secondary indicato Condary Secondary indicato Condare Maters Waters Markets Ma	ed d in Upper 12 Inche arks 55 t Deposits e Patterns in Wetlan rs (2 or more regular Root Channels in U tained Leaves	ds ad):	
Recorded Data (Describe in Re Strem, Lake, or Tid Describe in Recorded Data Photographs Describe in Recorded Data Available No Recorded Data Available eld Observations: Depth of Surface Water: Depth to Free Water in Pit:	e Gauge	<u>52 (</u> in.)	Primary indicators: Primary indicators: Saturate Primary indicators: Primary indicators: Secondary indicator Primary indi	ed ed in Upper 12 Inche arks ss ft Deposits e Patterns in Wetlan rs (2 or more requir I Root Channels in U tained Leaves il Survey Data	ds ad):	
Recorded Data (Describe in Re M Streem, Lake, or Tid M Streem, Lake, or Tid M Streem, Lake, or Tid M Recorded Data Available No Recorded Data Available eld Observations: Depth of Surface Water:	e Gauge	_	Primary indicators: Primary indicators: Saturate Of Water M Drat Lim Sedimer Secondary indicato Secondary indicato Notaber Oxidate: Drat Lim Secondary indicato Secondary indicato Secondary indicato Secondary indicato Secondary indicato	ed id in Upper 12 Inche arks ss t Deposits e Patterns in Wetlan s(2 or more require Root Channels in L tained Leaves sil Survey Data utral Test	ds ad):	
Recorded Data (Describe in Re Steam, Lake, or Tid C. Areital Photographs C. Chiter No Recorded Data Available d Observations: lepth of Surface Water: lepth to Free Water in Pit:	e Gauge	<u>52 (</u> in.)	Primary indicators: Primary indicators: Saturate Of Water M Drat Lim Sedimer Secondary indicato Secondary indicato Notaber Oxidate: Drat Lim Secondary indicato Secondary indicato Secondary indicato Secondary indicato Secondary indicato	ed ed in Upper 12 Inche arks ss ft Deposits e Patterns in Wetlan rs (2 or more requir I Root Channels in U tained Leaves il Survey Data	ds ad):	

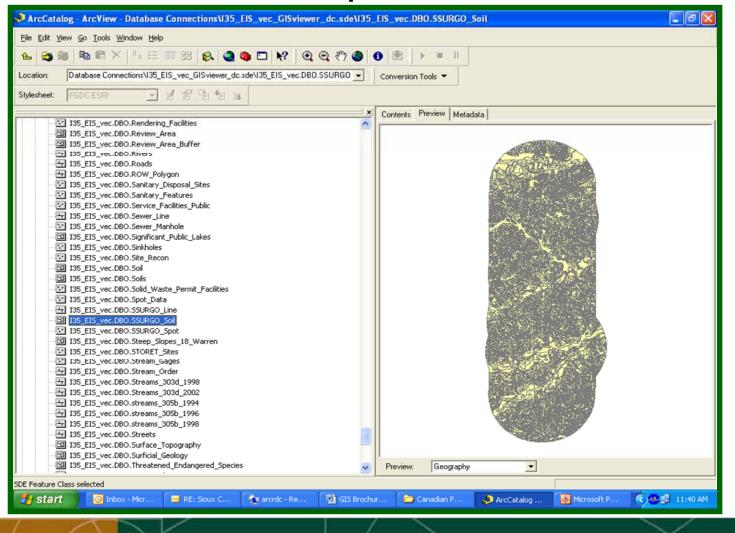




Solutions – Trend Analysis



Solutions – Data Acquisition & Maintenance




Solutions – Facility Management

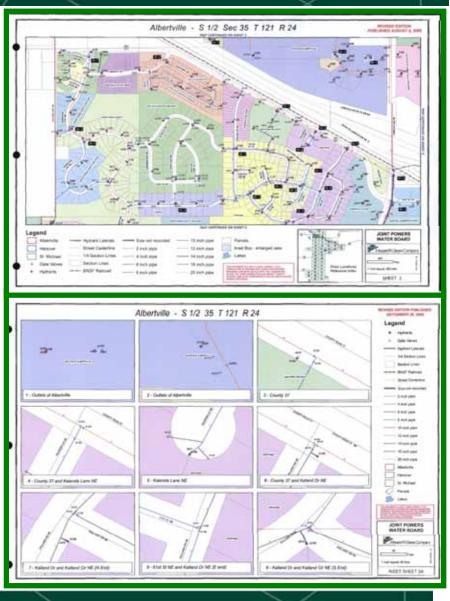






Solutions – Utility Mapping





Solutions – Mapping Environmental Impacts

(Wetlands, Hazardous Waste, Brownfields, Sensitive Species, NEPA, etc.)




Solutions – Production Agriculture



Important Life Lessons

- Honesty
- Integrity
- Communication
- 110% Effort
- Golden Rule
- Always Improve Skills!





Questions?

Contact Information

Scott R. Mattes, PE, CIH Geospatial Group Leader

Howard R. Green Company

4685 Merle Hay Road, Suite 106 Des Moines, IA 50322-1982 E-Mail: <u>smattes@hrgreen.com</u> Web: <u>http://www.hrgreen.com/</u> Phone: (515) 278-2913 Fax: (515) 278-1846